



PRIVATE SEWAGE DISPOSAL SYSTEM APPLICATION FORM

Application Date:DD / MMM	/ YYYY	Estimated Project S	tart Date: DD / MM / YYYY
		Estimated Project Comple	etion Date:DD / MM / YYYYY
Applicant Type: Homeowner The Permit Holder hereby certifies that this installation of issue of the permit, (b) is suspended or abandoner	Contractor on will be completed in accordance with the Alberta Safe d for a period of 120 days. An extension can be conside	Cost of Installation (Labour 8 ety Codes Act. A permit may expire if the unde red when applied for in writing prior to permit	rtaking to which it applies: (a) is not commenced within 90 days
Owner Name:	M	lailing Address:	
			Fax:
	Cell:		
"I hereby declare I am the owner o	n (Single Family Residential Only)	be conducted, and reside or w	vill reside on the property. I am doing the
Company Name:	M	lailing Address:	
City:	Prov: Postal Code:	Phone:	Fax:
Cell:	Email:		
PSDS Installer's Number	Print Private Sewage Installer's Nan	ne	Installer's Signature
Project Location in Beaver Cou	nty:		
Street Address:		Tax Ro	II #:
Legal Subdivision: Part of:	Section: Town	nship: Range: _	West of:
Subdivision Name:	Lot: _	Block:	Plan:
Directions:			
INSTALLATION:	TYPE OF WORK:	TREATMENT / DISPOSAL I	
☐ New installation	☐ Commercial	I	_
☐ Alteration	Residential	Treatment wound	☐ Disposal Field
Expected Volume of Sewage:	Number of Bedrooms	☐ Sewage Lagoon	Open (Surface) Discharge
m3 per day	☐ Work Camp	☐ Sand Filter	☐ Packaged Sewage Treatment Plant
Litres per day	Number of Men	Septic Tank Size	
☐ Gallons per day	Other	☐ Sewage Holding Tank Si	ze:
		☐ Other	
Description of Work:			
	COMPLETE THE ATTACHED	SITE EVALUATION REPORT	
Payment Type:	☐ Interac ☐ M/C ☐ Visa		
Permit Fee: \$		12	spections Group Inc. 2010 – 111 Avenue NW
+ SCC Levy*: \$		Phone: (780) 45- Fax: (780) 45-	
Total Cost: \$	Receipt #:	www	v.inspectionsgroup.com
*\$4.50 or 4% of the permit fee maximum \$5	660.00		

REMIT PAYMENT AND APPLICATION TO THE INSPECTIONS GROUP INC. PLEASE CONTACT THE INSPECTIONS GROUP INC. FOR INSPECTIONS ALLOWING 2 - 5 WORKING DAYS NOTICE AND PROVIDE SAFE ACCESS.

PSDS Application Summary Design Report

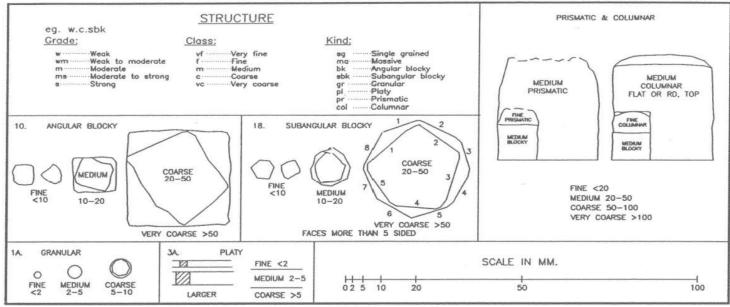
(Please Print Clearly)


				Legal La	and Descriptio	n				
1/4 section	Section	Township	Range	West	of	Lot	Lot Block		Plan	
Address	Street			Munici	Municipality			Lot Size (acres)		
				Develo	pment Details					
Туре:	☐ Reside	ential		☐ Co	mmercial			□ Other		
		Construction		1	novation/Repa		☐ Temporary			
Number of E	Bedrooms	Number of 0	Occupants	Averag	e Daily Flow	Peak Da	aily I	Flow		
Additional S	izing Info			ļ		<u> </u>				
7 darcionar 3	121116 11110.			Soil Inf	ormation					
# of Test Pit	s	(1 MINIMU	M for Open	Discharge	e, 2 MINIMUM f	or all oth	ers)			
			-	_	e Setback Distar					
Loading Rate	e		Linear Load	ling Rate						
Texture		Shape		Grade _		(Soil Pro	ofile	Used for D	esign)	
				System	Details					
=		(Check all ap	-							
	_	☐ Sand N			pen Discharge	•		n Gravel		
☐ Septic		☐ Gravit	•	_	t-Grade			bers		
□ Treatn	nent Plant	☐ Pressu	ıre Field	∐ La	igoon	□ Ot	her			
Tank Size _		(Ga	llons)	Dose V	olume	(Gall	lons)		
		(GP			ressure					
Trench Bot	tom	 (Sq	Ft)	Sand Layer(SqFt)						
Trench Len	gth	(Ft)		Chamb	er Size	(i	inch	1)		
Orifice Size	!	(incl	۱)	Squirt H	Height	(F	eet)		
Tank/Plant	: Make and	Model								
-		e and Mode	 el							
_		Make and N								
				Calland	D'	_				
Tank to Oc	cupied Buil	ding			k Distances	ortulina				
	cupied Buil ater Source			<u> </u>	Nearest Prop Soil Treatmen		٠.			
			nerty Line	!	be accurate)	11.				
North:	iene compe	South:	sperty Line	East:	be accurate,	West:				
	nent Compo	onent to Wa	ater Source			Type:				
		onent to Wa				Type:				
		onent to Oc					_	(Nearest)		
				Additio	nal Informatio	on				
					art 7 of the Sta					
	Incomplete	e applicatio	ns will res	ult in de	lays or refusal	ot Perm	it is	suance.		

Alberta Private Sewage Treatment System Soil Profile Log Form Owner Name or Job ID. Legal Land Location Test Pit GPS Coordinates LSD-1/4 Sec Twp Rg Mer Lot Block Plan Easting Northing Overall site slope % Vegetation notes: Slope position of test pit: Test hole No. Depth of Lab sample #1 Depth of Lab sample #2 Soil Subgroup Parent Material Drainage Depth Hori-Lab or Colour Gleying Mottling Structure Grade Consistence Moisture % Coarse Texture HT Fragments zon (cm) (in) Depth to Groundwater Limiting Soil Layer Characteristic, describe Depth to Seasonally Saturated Soil Depth to Limiting Soil Layer Limiting Topography Depth to Highly Permeable Layer **Key Limiting Features on System Design** Weather Condition notes: Comments: such as root depth and abundance or other pertinent observations:

Onsite Sewage System Site Evaluation Lot Diagram Sketch and Notes Project Name: Lot or Legal Description: Show the proposed ÎN location of the onsite sewage system and the following items indicating their distances from the proposed system: trees floodplains wells water sources surface water bedrock outcrops buildings property lines easement lines ditches or interceptors banks or steep fills driveways existing sewage systems underground utilities soil test pit and borehole locations Test Pit P1 □ drainage course slope direction borehole BH 1 Comments: Property line GPS coordinates: GPS coordinates of well: GPS coordinate of tank: GPS coordinates of soil treatment component corners:

Figure 4: Diagrammatic representation of soil structure





	SURFACE	STONINESS					
		Surface Area	Distance Apart (cm)				
S0 S1 S2 S3 S4 S5	non-stony slightly stony moderately stony very stony exceedingly stony excessively stony	<0.01% 0.01-0.1% 0.1-3% 3-15% 15-50% 50%	>30 10-30 2-10 1-2 0.1-5 0.1				

SLC	PE POSITION
С	- crest
u	 upper slope
m	- mid slope
t	- lower slope
t	- toe
d	- depression
1	- level

U	RAINAGE
VR	 very rapidly
R	- rapidly
w	- well
M	- moderately well
1	- imperfectly
P	- poorly
VP	- very poorly

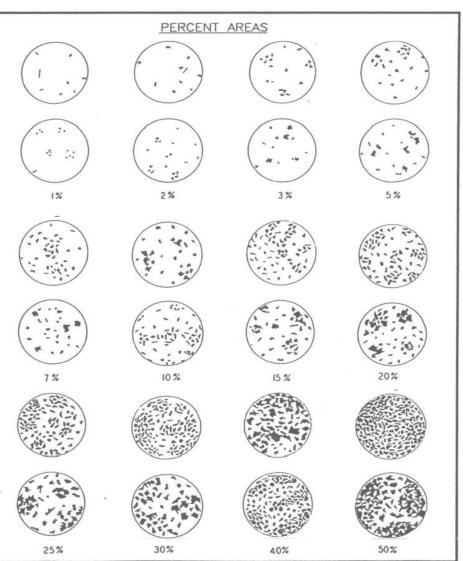


Table 10. Types, kinds and classes of soil structure.

Type Blocklike - soil particles arranged around a point and bounded by flat or rounded surfaces BK	Kind (Kind Code) Angular blocky (ABK) peds bounded by flattened, rectangular faces intersecting at relatively sharp angles	Structure Class and Code VF: very fine angular blocky F: fine angular blocky M: medium angular blocky C: coarse angular blocky VC: very coarse angular blocky Size 1 (mr)	m)
	Subangular blocky (SBK): peds bounded by slightly rounded, subrectangular faces with vertices ² of their intersections mostly subrounded	VF: very fine subangular blocky F: fine subangular blocky M: medium subangular blocky C: coarse subangular blocky VC: very coarse subangular blocky >50	
	Granular (GR): spheroidal peds bounded by curved or very irregular faces that do not adjoin those of adjacent peds	VF: very fine granular <1 F: fine granular 1-2 M: medium granular 2-5 C: coarse granular 5-10 VC: very coarse granular >10	
Platelike: soil particles arranged around a horizontal plane and generally bounded by relatively flat horizontal surfaces PL	Platy (PL): peds flat or platelike; horizontal planes more or less well developed	VF: very fine platy <1 F: fine platy 1-2 M: medium platy 2-5 C: coarse platy 5-10 VC: very coarse platy >10	
Prismlike: soil particles arranged around a vertical axis and bounded by relatively flat vertical surfaces. PR	Prismatic (PR): vertical faces of peds well defined and vertices ² angular (edges sharp); prism tops essentially flat	VF: very fine prismatic <10 F: fine prismatic 10-20 M: medium prismatic 20-50 C: coarse prismatic 50-100 VC: very coarse prismatic >100	
	Columnar (COL): vertical edges near top of columns not sharp (vertices ² subrounded); column tops flat, rounded, or irregular	VF: very fine columnar <10 F: fine columnar 10-20 M: medium columnar 20-50 C: coarse columnar 50-100 VC: very coarse prismatic >100	
Structureless: no observable aggregation of primary particles or no definite	Single grained (SGR):	Loose, incoherent mass of individual prima particles, as in sands	ıry
orderly arrangement around natural lines of weakness MA	Massive (MA):	amorphous; a coherent mass showing no evidence any distinct arrangement of soil particles; separat into clusters of particles; not peds	

Cloddy (CDY): not a structure; used to indicate the condition of some ploughed surface, grade, class, and shape too varied to be described in standard terms.

Consistence – moist soil						
• Loose:	No intact sample can be obtained.					
• Friable:	Structure breaks down with slight force between the fingers.					
• Firm:	Structure breaks down with moderate force between the fingers.					
• Extremely firm:	Structure breaks down with moderate force between the hands or					
-	slight foot pressure.					
• Rigid:	Structure breaks down only with foot pressure.					

The size limits refer to measurements in the smallest dimension of platy, prismatic, and columnar peds and to the largest of the nearly equal dimensions of blocky and granular peds.

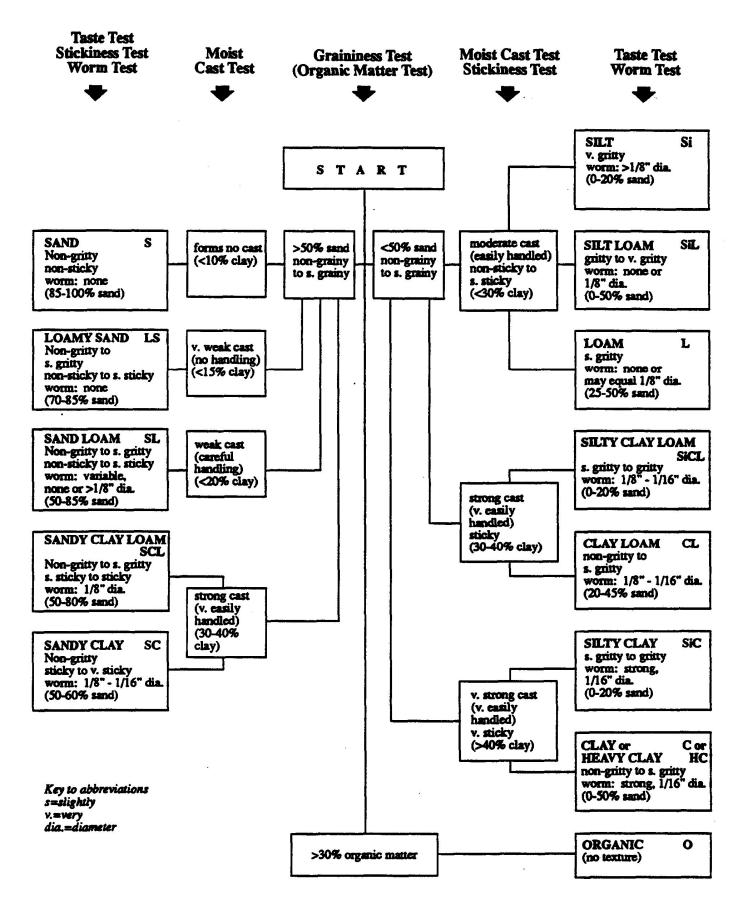
Definition of vertex (plural, vertices): the intersection of two planes of a geometrical figure.

Structure Grade Descriptions

Code		Structure Grade Definition
0	Massive /or single grained used to describe sands	This describes a soil that has no developed structure. There is no aggregation of primary particles or no definite orderly arrangement around natural lines of weakness.
1	Weak	Peds are either indistinct and barely evident in place, or observable in place but incompletely separated from adjacent peds. When disturbed, the soil material separates into a mixture of only a few entire peds, many broken peds and much unaggregated material.
2	Moderate	Peds are moderately durable, and are evident but not distinct in the undisturbed soil. When disturbed, the soil material parts into a mixture of many well formed, entire peds, some broken peds, and little unaggregated material. The peds may be handled without breaking and they part from adjoining peds to reveal nearly entire surfaces which have properties distinct from those caused by fracturing.
3	Strong	Peds are durable and evident in the undisturbed soil, adhere weakly to one another, withstand displacement and separate cleanly when the soil is disturbed. When removed, the soil material separates mainly into entire peds. Surfaces of unbroken peds have distinctive properties, compared to surfaces that result from fracturing.

Mottling Descriptions

Parameter	Code	Description				
Abundance	Few	<2% of the exposed surface				
	Common	2-20% of the exposed surface				
	Many	>20% of the exposed surface				
Size	Fine	< 5 mm				
	Medium	5-15 mm				
	Coarse	>15 mm				
Contrast	Faint	Evident only on close examination. Faint mottles commonly have the same hue as the colour to which they are compared and differ by no more than 1 unit of chroma or 2 units of value. Some faint mottles of similar but low chroma and value can differ by 2.5 units of hue.				
	Distinct	Readily seen, but contrast only moderately with the colour to which they are compared. Distinct mottles commonly have the same hue as the colour to which they are compared, but differ by 2 to 4 units of chroma or 3 to 4 units of value; or differ from the colour to which they are compared by 2.5 units of hue but by no ore than 1 unit of chroma or 2 units of value.				
	Prominent	Contrast strongly with the colour to which they are compared. Prominent mottles are commonly the most obvious colour feature in a soil. Prominent mottles that have medium chroma and value commonly differ from the colour to which they are compared by at least 5 units of hue if chroma and value are the same; or at least 1 unit of chroma or 2 units of value if hue differs by 2.5 units.				



√ (Complete	drawing	of propo	sed evet	am Javos		M DRAWI		ocation (of tank of	rc.		
•	Complete	urawiiig	or brobo	seu syste	יוו, ומאטנ	it or later	ais, posit	.1011 4110 1	ocation (n talik et		N	•
												0	
Common	ka.												
Commen												 	_
												 	_
			-:									 	
												 	_
													_